#### **Tritax Symmetry (Hinckley) Limited**

# HINCKLEY NATIONAL RAIL FREIGHT INTERCHANGE

### The Hinckley National Rail Freight Interchange Development Consent Order

**Project reference TR050007** 

# **HGV Route Management Plan & Strategy** (Appendices)

Report Prepared by: BWB Consulting Ltd

**Document reference: 17.4C** 

Revision: 12

#### 9 February 2024

Planning Act 2008

The Infrastructure Planning (Applications: Prescribed Forms and Procedure) Regulations 2009 Regulation 5(2)(q)

The Infrastructure Planning (Environmental Impact Assessment) Regulations 2017 Regulation 14



- Do not scale this drawing. All dimensions must be checked/ verified on site. If in doubt ask.
- This drawing is to be read in conjunction with all relevant architects, engineers and specialists drawings and specifications.
- All dimensions in millimetres unless noted otherwise. All levels in metres unless noted otherwise.
- Any discrepancies noted on site are to be reported to the engineer
- ANPR locations shown indicatively. Subject to detailed design, survey and approval by relevant highway authorities.

LCC Highway Boundary

P01 31.01.24 Preliminary Issue
Rev Date Details of issue / revision Issues & Revisions

Birmingham | 0121 233 3322

Leeds | 0113 233 8000

London | 020 7407 3879

Manchester | 0161 233 4000 www.bwbconsulting.com

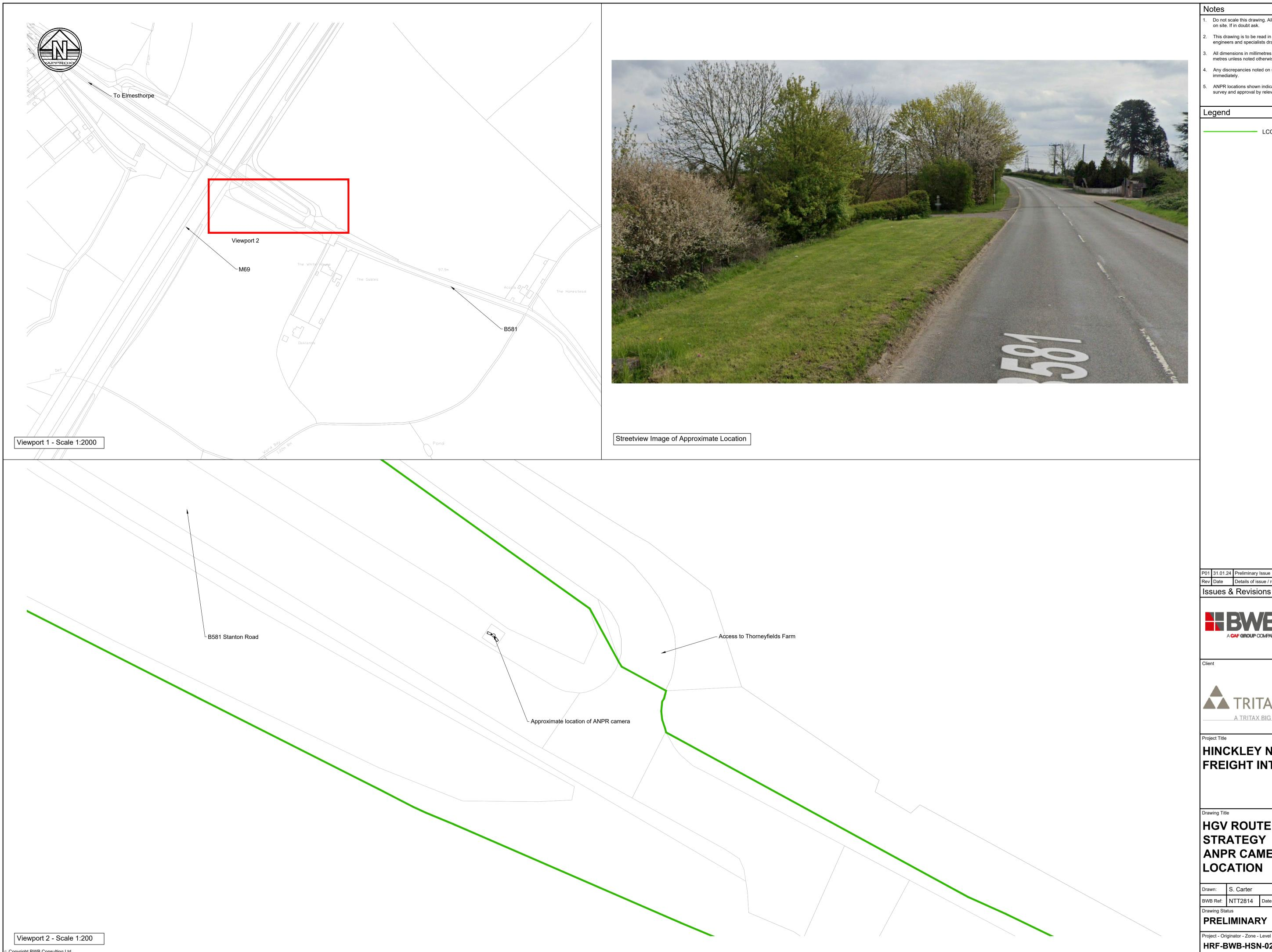


### HINCKLEY NATIONAL RAIL FREIGHT INTERCHANGE

## **HGV ROUTEING** STRATEGY **ANPR CAMERA 1**

Drawn:	S. Carter		Reviewed:	A. Passmore	
BWB Ref:	NTT2814	Date:	31.01.24	Scale@A1:	As Shown

Project - Originator - Zone - Level - Type - Role - Number 



- Do not scale this drawing. All dimensions must be checked/ verified on site. If in doubt ask.
- This drawing is to be read in conjunction with all relevant architects, engineers and specialists drawings and specifications.
- All dimensions in millimetres unless noted otherwise. All levels in metres unless noted otherwise.
- . Any discrepancies noted on site are to be reported to the engineer immediately.
- ANPR locations shown indicatively. Subject to detailed design, survey and approval by relevant highway authorities.

LCC Highway Boundary

P01 31.01.24 Preliminary Issue
Rev Date Details of issue / revision

Issues & Revisions



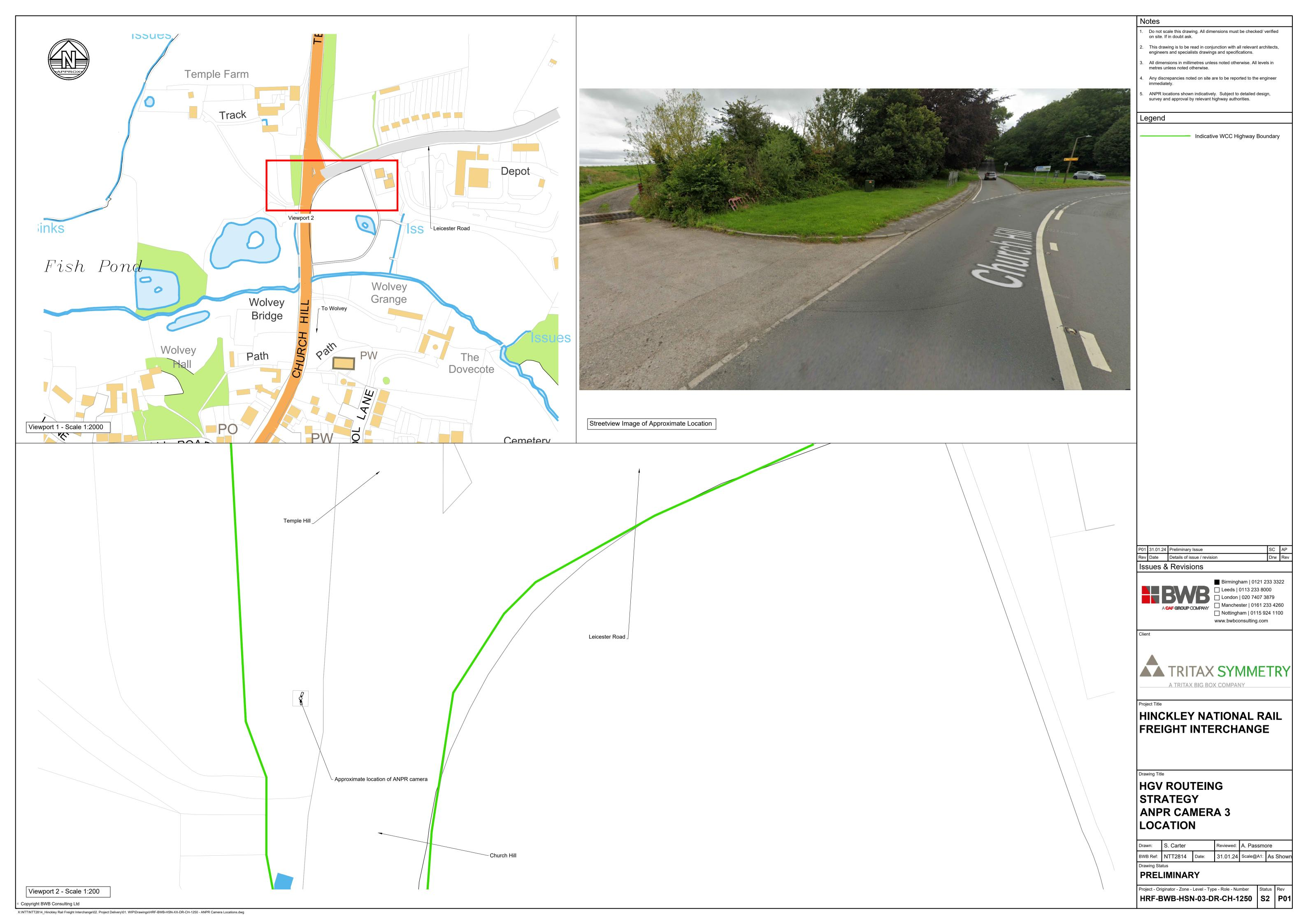


## HINCKLEY NATIONAL RAIL FREIGHT INTERCHANGE

## **HGV ROUTEING** STRATEGY **ANPR CAMERA 2**

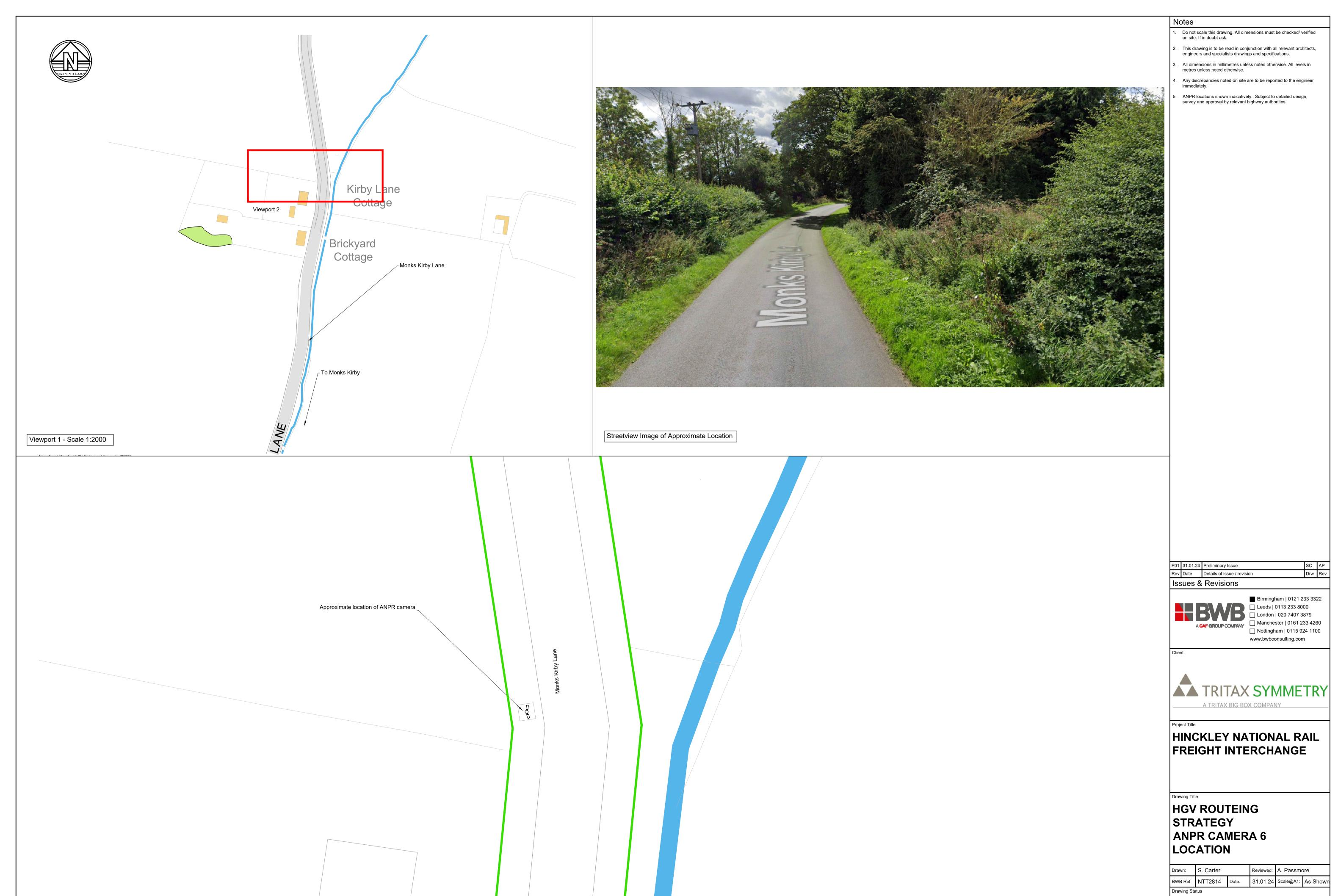
Drawn:	S. Carter		Reviewed:	A. Passmore	
BWB Ref:	NTT2814	Date:	31.01.24	Scale@A1:	As Shown

Project - Originator - Zone - Level - Type - Role - Number









Viewport 2 - Scale 1:200

X:\NTT\NTT2814\_Hinckley Rail Freight Interchange\02. Project Delivery\01. WIP\Drawings\HRF-BWB-HSN-XX-DR-CH-1250 - ANPR Camera Locations.dwg

Copyright BWB Consulting Ltd

PRELIMINARY

Project - Originator - Zone - Level - Type - Role - Number

